

Creating Excellence BfL12 Workshop

Julie Tanner Jo Widdecombe

21 May 2019

Purpose of the session

To provide an overview of BfL12 as a tool for delivering better design

You will gain an understanding of:

- BfL12 in policy
- The principles of BfL12
- BfL12's value in negotiating better places

National policy and BfL12

NPPF 2019 – Para 129

Local planning authorities should ... make appropriate use of, tools and processes for assessing and improving the design of development. *These include ...assessment* frameworks such as e. ...of most benefit if used ... early ... in the evolution of schemes, ...particularly important for ...large scale housing and mixed use developments. ...local planning authorities should have regard to the outcome from these processes, ...

| Building For Life 12 Question | Links with the NPPF (2018) | Links with Planning Policy Guidance |
|---|--|-------------------------------------|
| | Integrating into the neighbourhood | |
| 1. Connections | 84, 91a), 98, 103, 104c),108a) | 006, 008, 012, 015, 022 |
| 2. Facilities and services | 72b), 83d), 85a), 91a), 104a), 110, 118a), 127e), 129 | 006, 014, 015, 017 |
| 3. Public transport | 84, 110a), 102c), 105c), 123a), 137b) | 012, 014, 022 |
| 4. Meeting local housing requirements | 14b) and c), 15, 73, 75-78, 92e), 118, 145g) | 014, 015, 017 |
| | Creating a place | |
| 5. Character | 79e), 85a), 110c), 125, 170b) and c) | 006, 007, 015, 020, 023 |
| 6. Working with the site and its context | 57, 62, 72d), 84, 85, 104c), 108, 118, 121, 123c), 127e), 137, 158, 163, 168, 170a), 175, 180, 189 | 002, 007, 012, 020, 023 |
| 7. Creating well defined streets and spaces | 8b), 91a), 102e), 110c), 127 | 008, 012, 021, 023 |
| 8. Easy to find your way around | 8b), 91a), 110, 127 | 022 |
| | Street and home | |
| 9. Streets for all | 91a), 102, 110, 127d) | 006, 008, 012, 022, 042 |
| 10. Car parking | 122c), 105, 106 | 010, 040 |
| 11. Public and private space | 8b) and c), 83d), 91b), 92a), 96, 97, 99-101, 127d), e) and f) | 006, 007, 009, 010, 015, 016, |
| 12. External storage and amenity | 127 | 040 |

Generally: 2018 NPPF: 124-127, 130, 131


2018 NPPF: 124-127, 130, 131 2014 PPG*: 001, 004, 005, 029, 031 - 038 *2014 paragraph references within 'Design' guidance category. PPG on design due updated in spring 2019, to align with 2018 NPPF (MHCLG, November 2019)

The Maidstone BfL has been approved and endorsed by the Council's XXX Committee. It is designed to be used to support consultation community participation. It will also be used to: guide masterplans and design codes; frame pre-application discussions (applicants will

The sign of a good place to live

BUILDING


- 12 questions (rationalisation)
- Designed for community engagement as well as professionals
- Starting point for discussions
- No scoring regime
- <u>Avoid reds, minimise ambers,</u> <u>aim for greens</u>




RED - STOP - something is fundamentally wrong - this proposal should not be approved


AMBER - CAUTION - this aspect is giving cause for concern.A 'justifiable amber' = something out of the applicant's control.


GREEN - GO - this question can be answered.



evidence







Built for Life Schemes can be showcased on the web, use the kitemark as part of their sales and marketing, and be featured on an up-coming league table.



HENDON WATERSIDE - PHASE HENDON LONDON

MONTAGUE PARK WORINGHAM



HOLLYGATE PARK COTGRAVE BUSHCLIFFE NOT

THE MOOBINGS PLYMOUTH



STARVEHALL FARM CHELTEN MILLEROOK NEW BARN LANE CHELTENHA DERBYSHIRE



NINE FLMS WANDSWORTH



HASTINGS PARK ASHBY-DE-LA-ZOLICH



HANHAM HALL WHITTUCKS ROAD HANHAM

ROUSSILLON PARK ROUSSILLON BARRACKS RROY



THE CHOCOLATE WORKS

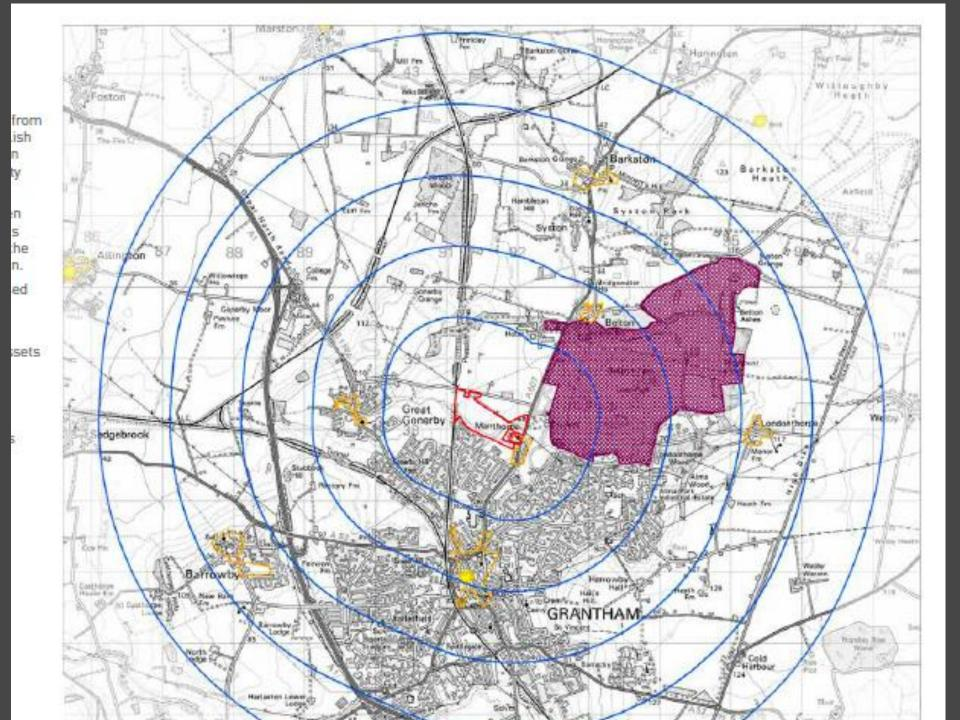


Workshop

Assessing design quality using BfL12

Manthorpe

- Outline planning application up to 550 dwellings
- Three access points Longcliffe Road, Rosedale Drive & Belton Lane
- Cycle/pedestrian network connecting to the existing public right of way
- Comprehensive green infrastructure retained hedgerows and trees, woodland, landscaped storm water attenuation, swales, formal and informal public open space and play spaces, community orchard with allotments
- New local community centre
- Primary School.







- Simplify Layout
- Utilise topography & key views
- Strengthen street hierarchy and connections
 E & W
- Promote walking & cycling, avoid cul-de-sacs
- Suggest parking options
- Comprehensive landscape strategy (hedges, trees & SuDS, space)
- Define central square
- Inform character



www.creatingexcellence.net